

## Norman Comprehensive Transportation Plan

### **TRANSPORTATION CONCEPTS**

**Sub-Committee Meeting** April 25, 2013

### Agenda






6:00-6:15	Review Transportation Needs/Group Assignment
6:15-6:20	5 Minute Break
6:20-7:20	Mixed Modal Work Session
7:20-7:25	5 Minute Break
7:25-7:55	Work Group Summaries
7:55-8:00	Next Steps and Wrap-Up

Meeting Goal: Refinement of transportation concepts and Subcommittee input of concept planning prioritization.

### **Public Input**



- Public Input Meeting April 15<sup>th</sup>
  - Small turnout; Presentation, modal stations, summary of input
  - Public Input:
    - Transit Station
      - Bus service to Section 8 Housing (list), MNTC, circulator spine routes, loops, destinations w/o transfers, bus shelters
      - Commuter rail
      - Bike loop Brooks, 24<sup>th</sup>, Robinson, Porter
      - Voice activated crossing
      - Main Street as 2-way
    - Auto/Parking
      - 72<sup>nd</sup> E connection, aesthetic improvements
      - RR grade separation @ Lindsey
      - Parking needs Campus Corner
    - Bike/Pedestrian
      - Bike lanes on side streets
      - Scenic pathways




### **Public Input**



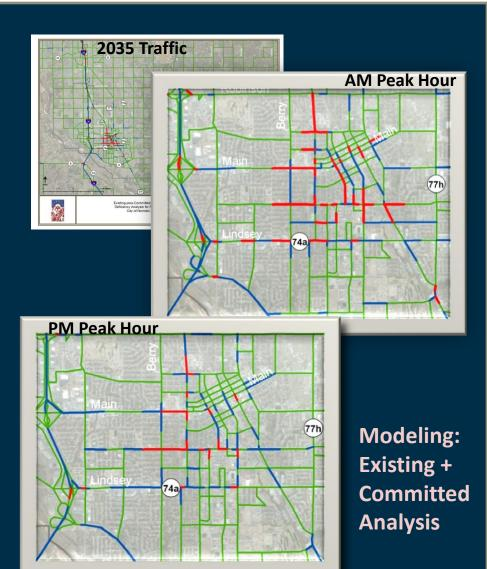


- OU Student Input Meeting April 25<sup>th</sup>
  - Rawls Engineering Building
  - Overview presentation, modal stations, student input
  - Summary of Input



### Roadway Needs

- North/South Capacity to downtown and areas to south
- Improvements for East/West capacity
- Connectivity between downtown and campus corner
- Parking:
  - Garage
  - Metering
  - Bus



#### **Transit Needs**



- Bus:
  - Enhance current service operations
  - System reconfiguration/expansion
- Commuter Rail:
  - Potential station locations
  - Funding
  - Land Use considerations
  - Regional Transportation Authority

# Airport, Freight and Emergency Response Needs



- Protect zoning around airport and industrial districts to serve freight, rail and air transportation needs
- Additional lane capacity for special events
- Additional grade separated crossing with RR
- Corridor enhancements
- Land use coordination

### Bike/Pedestrian Needs



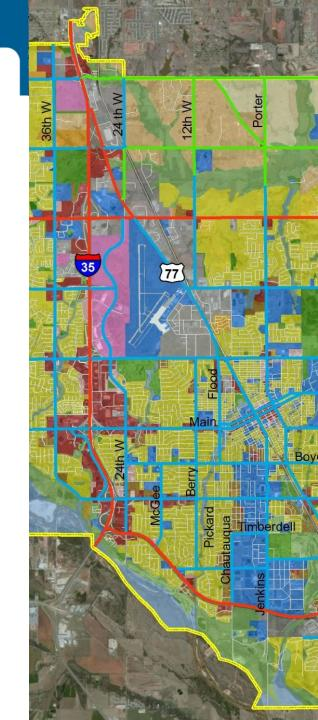


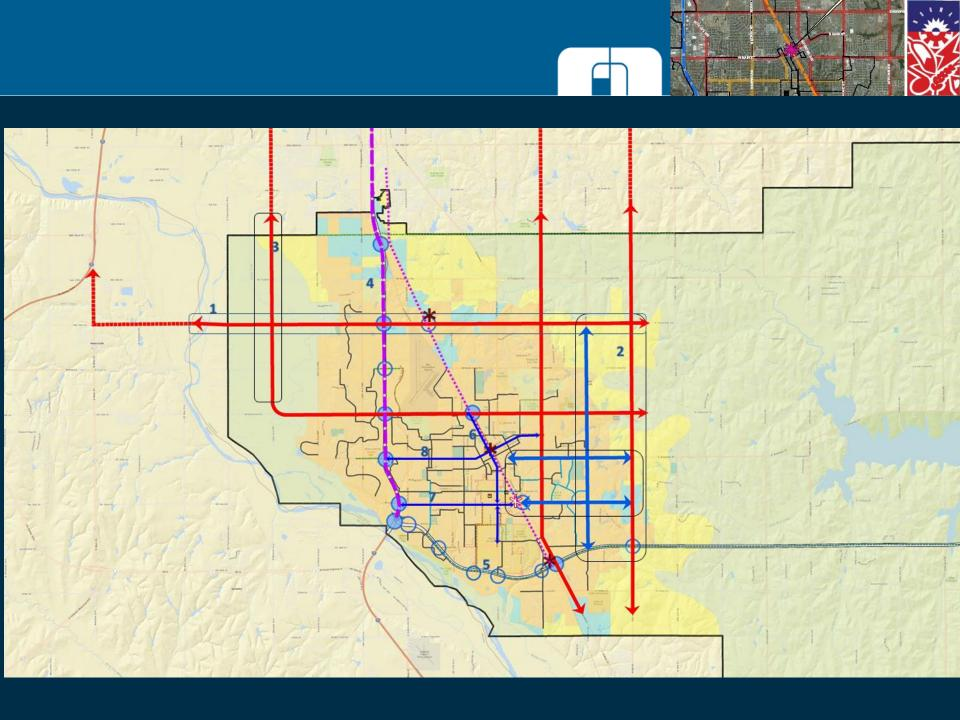
- Sidewalk system and gap improvements
- Pedestrian safety/mobility during construction
- Way-finding toward completed sidewalks
- Implementation/prioritization of:
  - Safe Routes to Schools
  - Safe Routes to Transit
  - Access from neighborhoods to parks
- Promote Bike & Walking
- Funding



# Breakout Session (6:20-7:20)

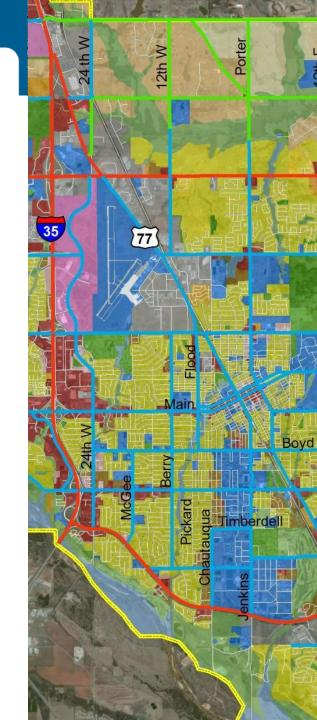
- Mixed Mode Groups
- Discuss Concept Plans
- Comment/Refine Plans
- Discuss Potential Priorities






### **Group Summaries and Next Steps**

- Group Summaries
- Concept Planning Prioritization
- Next Steps
  - Modal System Plan Development
  - Next Meeting: May 23<sup>rd</sup>





### Norman Comprehensive Transportation Plan

### **TRANSPORTATION CONCEPTS**

**Sub-Committee Meeting** April 25, 2013