



Norman Comprehensive Transportation Plan

THE CTP PLAN

CPTC Committee February 24, 2014

Transportation Planning for Moving Forward

- Framework for growth
- Land Use/transportation interface
- Multi-modal considerations
- System Alignments/ROW Preservation/Design Standards
- Coordination with other agency/city plans
- Infrastructure and utilities coordination
- Capital Improvements Programming
- Funding of Improvements
- Economic benefit
- Statement of Community Policy



Benefits of Transportation Planning

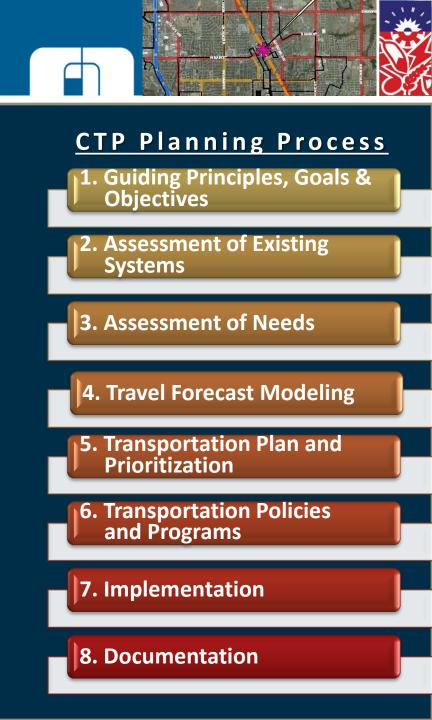
- Informed Public
- Increased Mobility, Options and Safety
- Facilitate Growth and Development
- Community Connectivity
- Sensitivity to Land Planning





Project Overview

- CTP Input and Research
 - Existing System
 - System Needs
- Sub-Committee Work
- Plan Concepts and Refinement
- Modal Plans
- Draft CTP Document
 - Basis for the Plan
 - Transportation System Needs
 - Transportation System Master Plan
 - System Implementation Plan



Guiding Principles, Goals, Objectives

Special Place to Live

- Vibrant Norman Community in 2035
- Transportation and Infrastructure focus on both people and places
- Enhanced transportation choices and accessibility
- Create a unique place with lasting value
- Blends seamlessly with the character of Norman's neighborhoods, employment centers and activity centers

Mobility

- Seamless system of transportation options and solutions
- Norman Moving Forward's emphasis on system management and operations, context sensitive and complete streets designs
- Range of accessible and convenient, multi-modal transportation choices that provide connections between neighborhoods and destinations

Maintain and Preserve Existing Infrastructure

- Priority on maintenance, rehabilitation, safety and reconstruction
- Neighborhood viability through maintaining streets, sidewalks, utilities, storm water systems and other infrastructure facilities
- Investments balance transportation needs of the community and local neighborhoods

Fiscal Stewardship

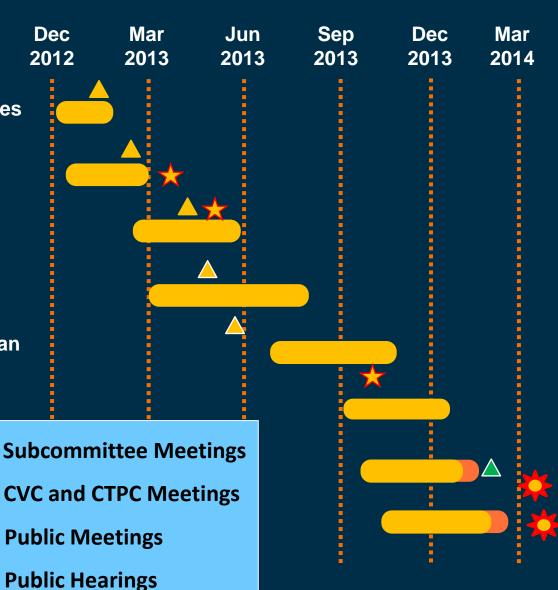
- Provide a detailed roadmap of actions for transportation and infrastructure improvements
- Investments maximize the benefits for multiple user groups in a way that is fiscally and environmentally responsible
- Input from the community-at-large and ongoing dialogue with stakeholders

Enhance Economic Vitality

- Promotes economic growth while using resources in an efficient and effective manner
- Supports a diverse, vibrant local economy with a strong tax base
- Reduces the fiscal burden on residents to provide city services

Public Input to the CTP

- **1. Guiding Principles, Goals and Objectives**
- 2. Existing Transportation Systems
- **3. Assessment of Transportation Needs**
- 4. Forecast Transportation Conditions
- 5. Develop Long Range Improvements Plan
- 6. Transportation Policies and Programs
- 7. Implementation
- 8. Documentation



Norman Comprehensive Transportation Plan

A Multi-Modal Plan for 2035.

Modal Elements

- Thoroughfare Plan and Typical Sections
- Bike & Pedestrian Plan, Sidewalk Completion Plan
- Transit Service Plan
- Airport, Freight and Emergency Response

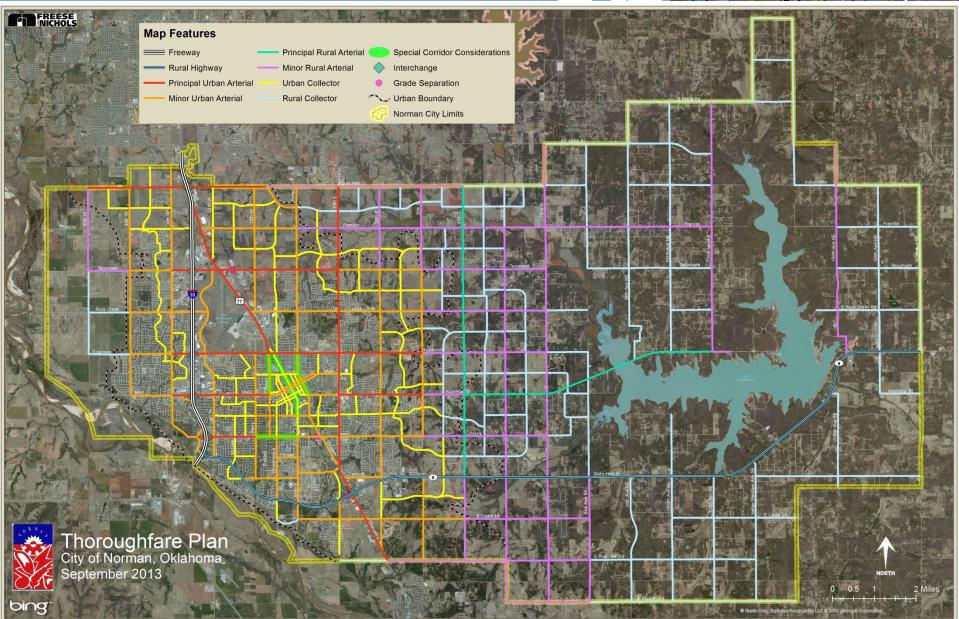






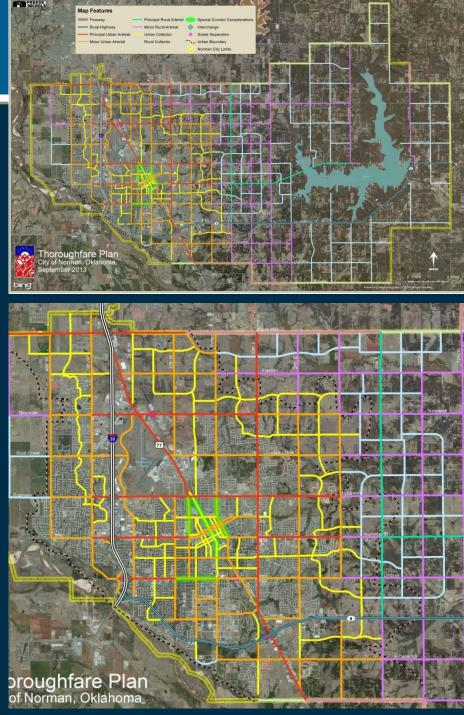


Thoroughfare Plan



Highlights of the Thoroughfare Plan

- Added definition to functional classification and network
- Design options for roadway sections
- Formalization of internal loop for regional connection
- Identification of Collector network supporting section grid
- Creation of Special Corridors
- Railroad grade separations at Tecumseh and Lindsey

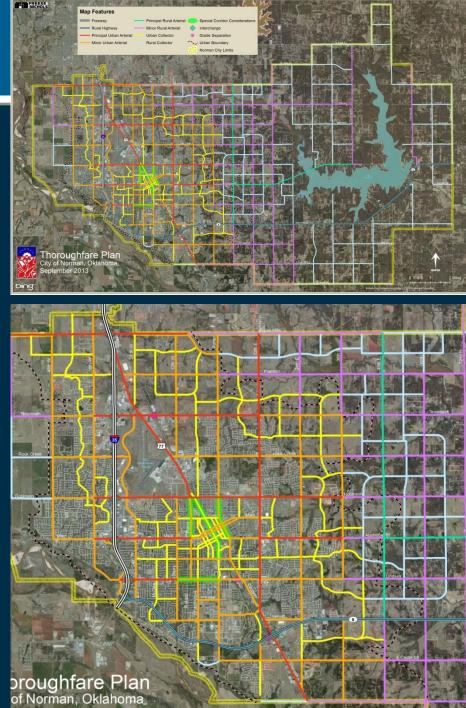


Highlights of the Thoroughfare Plan

- Extension of James Garner
- Increased significance of Jenkins and Chautauqua from SH 9
- Re-thinking Main and Gray Streets thru downtown
- Main/Gray (Porter to Roundabout)

С

- Special Corridor Considerations
 - Lindsey Street
 - Porter Avenue
 - Flood Avenue
 - James Garner
- Rural Principal Arterials
 - 48th Avenue East
 - Alameda Street

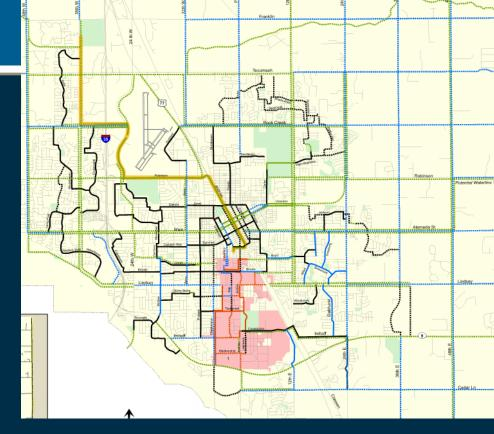


Highlights of the Bike & Pedestrian Plan

- Side-paths: 8-10' along roadway
 - 12th Ave. E
 - 48th Ave. E (thru rural Norman)
 - Lindsey (12th Ave. E to Classen)
 - Robinson / Main corridor

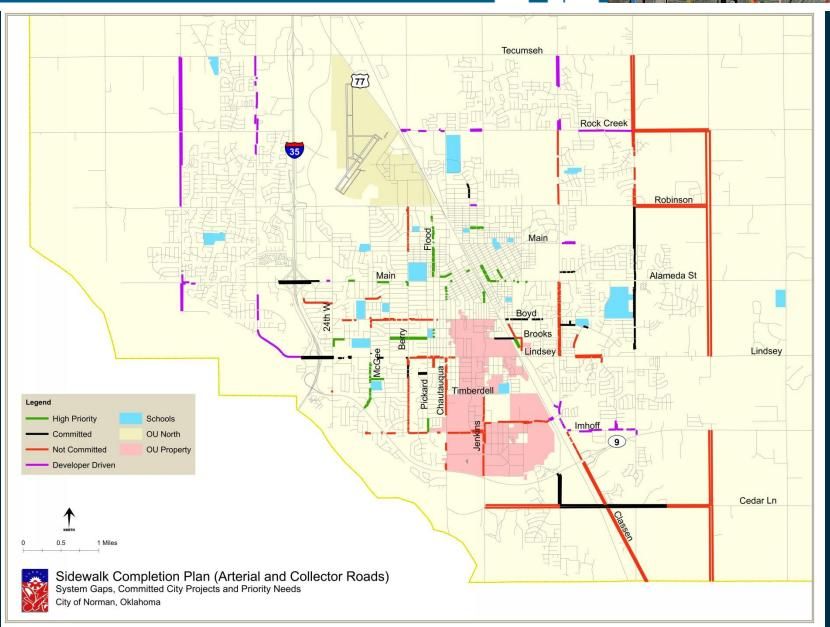
• Multi-use paths: 10-12' off road

- Extension of Legacy Trail around Max Westheimer Airport
- SH 9 Path
- Robinson Waterline Path
- On-Street Facility Standards
 - Bike lanes on urban minor arterials
 - Shoulder bike lanes on all rural principal/minor arterials



- Notable Bike Lanes along:
 - Berry Road (Lindsey to Robinson)
 - Lindsey (Elm to 24thAve. W)
 - Rock Creek Road, E and W of Airport
 - University/Webster

Sidewalk Completion Plan



Highlights of the Transit Plan

- 2008 CARTS Plan; enhanced for:
 - Porter-Classen corridor
 - Moore Norman Technology Center
 - University North Park
 - SH9/Cedar Lane area
- Increased service frequency and hours of operation
- Better accommodation of patrons with wheelchairs
- ADA compliance at stops
- Regional Commuter Rail Stations
 - Tecumseh, Downtown, SH9/Imhoff
 - Platform for OU special events
- IH35 Reversible HOV lane concept



Airport, Freight and Emergency Response Needs

- Protect zoning around airport and industrial districts to serve freight, rail and air transportation needs
- Additional lane capacity for special events
- Additional grade separated crossing with RR
- Corridor enhancements
- Land use coordination

System Implementation Plan

- Implementation Strategy
 - Immediate, Ongoing
 - Short Range (0 to 5 years)
 - Medium Range (5 to 10 years)
 - Long Range (10 to 20 years)
- Actions to Achieve CTP Goals
 - Institute design standards and procedures
 - Focus on Goals & Objectives, Performance Measures
- Prioritized Projects and Programs
 - Special Corridors
 - Strategic funding opportunities
- Funding Sources
 - Local and Public Private Partnerships
 - Regional & State
 - Federal

What We Heard from The Citizen Visioning Committee



- Review/Comment on CTP Recommendations
 - Thoroughfare Plan:
 - Specific issues on RR grade separations, associated cost and prioritization
 - Discussion of key corridors, potential timing and configuration relative to other recommended projects
 - Considerations for project prioritization.
 - Transit Plan:
 - Incorporation of 2008 CARTS plan, need to have more incremental projects ("Pilot projects") to advance current transit to recommended system.
 - Approval to commuter rail station locations
 - Bike Plan: Specific feedback on system additions.
- Comments to Implementation and Funding Strategies
 - General approval of short/medium/long-range prioritization.
 - Any new funding strategies need to be evaluated relative to current policies and benchmarking with other municipalities in the region.

Next Steps Going Forward



- Public Hearing Process (Tentative)
 - Planning Commission (March 13, 2014)
 - City Council(March 18, 2014)


Comprehensive Transportation Plan Upcoming Meetings February 2014 – March 2014

	Staff Team Meeting	CTP Visioning Committee Meeting	Presentation to CPTC Committee	Staff Team Meeting - Debrief	Planning Commission	Council Study Session	Council Adoption
Monday, February 24, 2014	9:00 -12:00 noon	3:00 p.m.	5:30 p.m.				
Tuesday, February 25, 2014				9:00 a.m.			
Thursday, March 13, 2014	2:00 -4:00 p.m.				6:30 p.m.		
Tuesday, March 18, 2014	2:00 - 4:00 p.m.					5:00 p.m.	
Date to be determined							•

Your Thoughts and Comments.....

- Key CTP Recommendations
- CTP Modal Plans
- CTP Implementation Strategies







Norman Comprehensive Transportation Plan

THE CTP PLAN

CTPC Committee February 24, 2014