U.S. DEPARTMENT OF HOMELAND SECURITY

Federal Emergency Management Agency National Flood Insurance Program

ELEVATION CERTIFICATE Important: Follow the instructions on pages 1–9.

Copy all pages of this Elevation Certificate and all attachments for (1) community official, (2) insurance agent/company, and (3) building owner.

SECTION A - PROPERTY INFORMATION	FOR INSURANCE COMPANY USE		
A1. Building Owner's Name Matthew Spaulding	Policy Number:		
A2. Building Street Address (including Apt., Unit, Suite, and/or Bldg. No.) or P.O. Route and Box No. 11350 Stella Road	Company NAIC Number:		
City State Norman Oklahoma	ZIP Code 73026		
A3. Property Description (Lot and Block Numbers, Tax Parcel Number, Legal Description, etc.) PT NW/4, Section 26, Township 10 North, Range 1 West, Cleveland County, Oklahoma			
A4. Building Use (e.g., Residential, Non-Residential, Addition, Accessory, etc.) Non-Residential			
A5. Latitude/Longitude: Lat 35*19'02.04" N Long. 97*16'50.59" W Horizontal Datu	m: NAD 1927 X NAD 1983		
A6. Attach at least 2 photographs of the building if the Certificate is being used to obtain flood insur	ance.		
A7. Building Diagram Number1A			
A8. For a building with a crawlspace or enclosure(s):			
a) Square footage of crawlspace or enclosure(s) N/A sq ft			
b) Number of permanent flood openings in the crawlspace or enclosure(s) within 1.0 foot above	e adjacent gradeN/A		
c) Total net area of flood openings in A8.b N/A sq in			
d) Engineered flood openings?			
A9. For a building with an attached garage:			
a) Square footage of attached garage N/A sq ft			
b) Number of permanent flood openings in the attached garage within 1.0 foot above adjacent	grade N/A		
c) Total net area of flood openings in A9.b N/A sq in			
d) Engineered flood openings? Yes No			
a) Ziigiiloo/oz iiood opoliiligot - [] too - [] too			
ȘECTION B – FLOOD INSURANCE RATE MAP (FIRM) INFORMA			
B1. NFIP Community Name & Community Number City of Norman / 400046 B2. County Name Cleveland	B3. State Oklahoma		
B4. Map/Panel B5. Suffix B6. FIRM Index Date B7. FIRM Panel Effective/ Revised Date B8. Flood Zone(s	B9. Base Flood Elevation(s) (Zone AO, use Base Flood Depth)		
40027C0210 H 02/20/2013 09/26/2008 A	1073.3		
B10. Indicate the source of the Base Flood Elevation (BFE) data or base flood depth entered in Iter FIS Profile FIRM X Community Determined Other/Source:	n B9:		
B11. Indicate elevation datum used for BFE in Item B9: NGVD 1929 X NAVD 1988 O	ther/Source:		
B12. Is the building located in a Coastal Barrier Resources System (CBRS) area or Otherwise Prot	ected Area (OPA)? 🗌 Yes 🗵 No		
Designation Date: CBRS OPA			

ELEVATION CERTIFICATE

min Ottification and Spaces, exp.)				FOR INSURANCE COMPANY USE	
	ng Street Address (including Apt., Unit, Suite, and/o Stella Road	r Bldg. No.) or P.O. Rou	te and Box No.	Policy Number:	
City	Sta	te ZIP	Code	Company NAIC Number	
Norm	an Ó Okl	iahoma 7302	26		
	SECTION C – BUILDING EL	EVATION INFORMAT	ION (SURVEY R	EQUIRED)	
	*A new Elevation Certificate will be required when c		ng is complete.	1	
C2.	Elevations – Zones A1–A30, AE, AH, A (with BFE), Complete Items C2.a–h below according to the buil Benchmark Utilized: City of Norman / Station 66	ding diagram specified i Vertical Datum:	n Item A7. In Puert	AE, AR/A1–A30, AR/AH, AR/AO. o Rico only, enter meters. —————	
	Indicate elevation datum used for the elevations in i ☐ NGVD 1929 ☑ NAVD 1988 ☐ Other/	Source:			
	Datum used for building elevations must be the sam	ne as that used for the E	BFE.	Check the measurement used.	
	a) Top of bottom floor (including basement, crawlsp	nace or enclosure floor	1081_87		
	·	Sace, or cholosure hoor,	· N/A		
	b) Top of the next higher floor	ni=	N/A	<u> </u>	
	c) Bottom of the lowest horizontal structural members	er (V Zones only)	N/A	x feet meters	
	d) Attached garage (top of slab)	•		X feet meters	
	 e) Lowest elevation of machinery or equipment ser (Describe type of equipment and location in Con 	vicing the building nments)	N/A	🔀 feet 🗌 meters	
	f) Lowest adjacent (finished) grade next to building	j (LAG)	<u>1077</u> . <u>88</u>	x feet meters	
	g) Highest adjacent (finished) grade next to building	g (HAG)	1082 <u>19</u>	X feet meters	
	 h) Lowest adjacent grade at lowest elevation of destructural support 	ck or stairs, including	N/A	X feet meters	
	SECTION D - SURVEYOR	, ENGINEER, OR ARC	CHITECT CERTIF	CATION	
This certification is to be signed and sealed by a land surveyor, engineer, or architect authorized by law to certify elevation information. I certify that the information on this Certificate represents my best efforts to interpret the data available. I understand that any false statement may be punishable by fine or imprisonment under 18 U.S. Code, Section 1001.					
	e latitude and longitude in Section A provided by a li			Check here if attachments.	
	fier's Name	License Number		-CCCCCCCO	
Alle	E. Henry	LS 1335		SSIONAL	
Title Lan	i Surveyor			TESSIONAL LAND	
Company Name Stout & Henry Surveying, Inc.			SENSE SENSE ALMANA ALMANA ALMANA ALMANA ALMANA ALMANA ALMANA ALMANA ALMANA ALMANA ALMANA ALMANA ALMANA ALMANA ALMANA ALMANA ALMANA ALMANA ALMANA ALMANA ALMANA ALMANA ALMANA ALMANA ALMANA ALMANA ALMANA ALMANA ALMANA ALMANA ALMANA ALMANA ALMANA ALMANA ALMANA ALMANA ALMANA ALMANA ALMANA ALMANA ALMANA ALMANA ALMANA ALMANA ALMANA ALMANA ALMANA ALMANA ALMANA ALMANA ALMANA ALMANA ALMANA ALMANA ALMANA ALMANA ALMANA ALMANA ALMANA ALMANA ALMANA ALMANA ALMANA ALMANA ALMANA ALMANA ALMANA ALMANA ALMANA ALMANA ALMANA ALMANA ALMANA ALMANA ALMANA ALMANA ALMANA ALMANA ALMANA ALMANA ALMANA ALMANA ALMANA ALMANA ALMANA ALMANA ALMANA ALMANA ALMANA ALMANA ALMANA ALMANA ALMANA ALMANA ALMANA ALMANA ALMANA ALMANA ALMANA ALMANA ALMANA ALMANA ALMANA ALMANA ALMANA ALMANA ALMANA ALMANA ALMANA ALMANA ALMANA ALMANA ALMANA ALMANA ALMANA ALMANA ALMANA ALMANA ALMANA ALMANA ALMANA ALMANA ALMANA ALMANA ALMANA ALMANA ALMANA ALMANA ALMANA ALMANA ALMANA ALMANA ALMANA ALMANA ALMANA ALMANA ALMANA ALMANA ALMANA ALMANA ALMANA ALMANA ALMANA ALMANA ALMANA ALMANA ALMANA ALMANA ALMANA ALMANA ALMANA ALMANA ALMANA ALMANA ALMANA ALMANA ALMANA ALMANA ALMANA ALMANA ALMANA ALMANA ALMANA ALMANA ALMANA ALMANA ALMANA ALMANA ALMANA ALMANA ALMANA ALMANA ALMANA ALMANA ALMANA ALMANA ALMANA ALMANA ALMANA ALMANA ALMANA ALMANA ALMANA ALMANA ALMANA ALMANA ALMANA ALMANA ALMANA ALMANA ALMANA ALMANA ALMANA ALMANA ALMANA ALMANA ALMANA ALMANA ALMANA ALMANA ALMANA ALMANA ALMANA ALMANA ALMANA ALMANA ALMANA ALMANA ALMANA ALMANA ALMANA ALMANA ALMANA ALMANA ALMANA ALMANA ALMANA ALMANA ALMANA ALMANA ALMANA ALMANA ALMANA ALMANA ALMANA ALMANA ALMANANA ALMANANA ALMANANA ALMANANA ALMANANA ALMANANA ALMANANA ALMANANA ALMANANA ALMANANA ALMANANA ALMANANA ALMANANA ALMANANA ALMANANANA ALMANANA ALMANANA ALMANANA ALMANANA ALMANANA ALMANANANA ALMANANA ALMANANANA ALMANANA ALMANANANANA ALMANANANANA ALMANANANANANANANANANA ALMANANANANANANANANANANANANANANANANANANA		
Add 500	ress I S. Berryman Road			Heres See	
City		State	ZIP Code	- PALAHOMP OF I	
Okla	homa City	Oklahoma	73150	Common and a second	
	ature I Thing	Date 01/15/2019	Telephone (405) 741-1675	`	
Cop	all pages of this Elevation Certificate and all attachme	ents for (1) community of	ficial, (2) insurance	agent/company, and (3) building owner.	
Con	ments (including type of equipment and location, pe	r C2(e), if applicable)	•		
C2(e) - There is no outside machinery or equipment serving the building.					
		:			

ELEVATION CERTIFICATE

IMPORTANT: In these spaces, copy the correspon				FOR INSURAN	CE COMPANY USE
Building Street Address (including Apt., Unit, Suite, a 11350 Stella Road				Policy Number:	
City	State	ZIP Code		Company NAIC	Number
Norman	Oklahoma	73026			
SECTION E – BUILDING E FOR ZO	LEVATION INFO NE AO AND ZOI	ORMATION (SUR) NE A (WITHOUT B	/EY NOT F FE)	REQUIRED)	
For Zones AO and A (without BFE), complete Items E complete Sections A, B, and C. For Items E1–E4, use enter meters.	E1–E5. If the Certi e natural grade, if a	ificate is intended to available. Check the	support a l measurem	LOMA or LOMR nent used. In Pu	-F request, erto Rico only,
E1. Provide elevation information for the following ar the highest adjacent grade (HAG) and the lowes	nd check the appro t adjacent grade (opriate boxes to sho LAG).	w whether	the elevation is	above or below
 a) Top of bottom floor (including basement, crawlspace, or enclosure) is 		feet	meters	above or	below the HAG.
 b) Top of bottom floor (including basement, crawlspace, or enclosure) is 		feet	meters	above or	below the LAG.
E2. For Building Diagrams 6–9 with permanent flood	openings provide	ed in Section A Item	s 8 and/or 9	(see pages 1–	2 of Instructions),
the next higher floor (elevation C2.b in the diagrams) of the building is	<u>~</u>	feet		_	below the HAG.
E3. Attached garage (top of slab) is	· .		meters	above or	below the HAG.
E4. Top of platform of machinery and/or equipment servicing the building is		[feet	☐ meters	above or	below the HAG.
E5. Zone AO only: If no flood depth number is availa floodplain management ordinance? Yes	ble, is the top of t	he bottom floor elev lown. The local offi	ated in acc cial must co	ordance with the ertify this inform	e community's ation in Section G.
SECTION F - PROPERTY OV	WNER (OR OWN	ER'S REPRESENTA	ATIVE) CEI	RTIFICATION	
The property owner or owner's authorized representa community-issued BFE) or Zone AO must sign here.	ative who complete The statements in	es Sections A, B, and Sections A, B, and	d E for Zon E are corre	e A (without a F ect to the best o	FEMA-issued or f my knowledge.
The property owner or owner's authorized representation community-issued BFE) or Zone AO must sign here. Property Owner or Owner's Authorized Representation	The statements in	es Sections A, B, and n Sections A, B, and	d E for Zon E are corre	e A (without a Fect to the best o	EMA-issued or f my knowledge.
community-issued BFE) or Zone AO must sign here.	The statements in	es Sections A, B, and Sections A, B, and City Norman	E are corre	ect to the pest o	EMA-issued or f my knowledge. ZIP Code
community-issued BFE) or Zone AO must sign here. Property Owner or Owner's Authorized Representative	The statements in	City	Star Okl	te	T my knowleage.
community-issued BFE) or Zone AO must sign here. Property Owner or Owner's Authorized Representative Address	The statements in	City Norman	Star Okl	te ahoma	T my knowleage.
community-issued BFE) or Zone AO must sign here. Property Owner or Owner's Authorized Representative Address Signature	The statements in	City Norman	Star Okl	te ahoma	T my knowleage.
community-issued BFE) or Zone AO must sign here. Property Owner or Owner's Authorized Representative Address Signature	The statements in	City Norman	Star Okl	te ahoma	T my knowleage.
community-issued BFE) or Zone AO must sign here. Property Owner or Owner's Authorized Representative Address Signature	The statements in	City Norman	Star Okl	te ahoma	T my knowleage.
community-issued BFE) or Zone AO must sign here. Property Owner or Owner's Authorized Representative Address Signature	The statements in	City Norman	Star Okl	te ahoma	T my knowleage.
community-issued BFE) or Zone AO must sign here. Property Owner or Owner's Authorized Representative Address Signature	The statements in	City Norman	Star Okl	te ahoma	T my knowleage.
community-issued BFE) or Zone AO must sign here. Property Owner or Owner's Authorized Representative Address Signature	The statements in	City Norman	Star Okl	te ahoma	T my knowleage.
community-issued BFE) or Zone AO must sign here. Property Owner or Owner's Authorized Representative Address Signature	The statements in	City Norman	Star Okl	te ahoma	T my knowleage.
community-issued BFE) or Zone AO must sign here. Property Owner or Owner's Authorized Representative Address Signature	The statements in	City Norman	Star Okl	te ahoma	T my knowleage.
community-issued BFE) or Zone AO must sign here. Property Owner or Owner's Authorized Representative Address Signature	The statements in	City Norman	Star Okl	te ahoma	T my knowleage.
community-issued BFE) or Zone AO must sign here. Property Owner or Owner's Authorized Representative Address Signature	The statements in	City Norman	Star Okl	te ahoma	T my knowleage.

ELEVATION CERTIFICATE

IMPORTANT: In these spaces, copy the corre	FOR INSURANCE COMPANY USE		
Building Street Address (including Apt., Unit, St 11350 Stella Road	ite, and/or Bldg. No.)	or P.O. Route and Box	No. Policy Number:
City Norman	State Oklahoma	ZIP Code 73026	Company NAIC Number
SECTIO	N G - COMMUNITY	INFORMATION (OPTIC	NAL)
The local official who is authorized by law or ord Sections A, B, C (or E), and G of this Elevation used in Items G8–G10. In Puerto Rico only, en	Certificate. Complete	the community's floodpl the applicable item(s) a	ain management ordinance can complete nd sign below. Check the measurement
engineer, or architect who is authorize data in the Comments area below.)	ed by law to certify ele	evation information. (Indi	gned and sealed by a licensed surveyor, cate the source and date of the elevation
or Zone AO.			a FEMA-issued or community-issued BFE)
G3. The following information (Items G4–	G10) is provided for c	ommunity floodplain ma	
G4. Permit Number	G5. Date Permit tss	ued	G6. Date Certificate of Compliance/Occupancy Issued
G7. This permit has been issued for:	New Construction	Substantial Improvem	ent
G8. Elevation of as-built lowest floor (including of the building:	basement)	<u> </u>	feet meters Datum
G9. BFE or (in Zone AO) depth of flooding at t	he building site:		feet meters Datum
G10. Community's design flood elevation:		[feet meters Datum
Local Official's Name		Title	
Community Name		Telephone	
Signature		Date	
Comments (including type of equipment and loc	ation, per C2(e), if ap	plicable)	
:			
	pa .		`
		:	Check here if attachments.

BUILDING PHOTOGRAPHS

ELEVATION CERTIFICATE

See Instructions for Item A6.

OMB No. 1660-0008 Expiration Date: November 30, 2018

IMPORTANT: In these spaces, o	FOR INSURANCE COMPANY USE		
Building Street Address (including 11350 Stella Road	g Apt., Unit, Suite, and/or Bldg. No.) o	r P.O. Route and Box No.	Policy Number:
City Norman	State Okļahoma	ZIP Code 73026	Company NAIC Number

If using the Elevation Certificate to obtain NFIP flood insurance, affix at least 2 building photographs below according to the instructions for Item A6. Identify all photographs with date taken; "Front View" and "Rear View"; and, if required, "Right Side View" and "Left Side View." When applicable, photographs must show the foundation with representative examples of the flood openings or vents, as indicated in Section A8. If submitting more photographs than will fit on this page, use the Continuation Page.




Photo One Caption FRONT OF BUILDING 01-14-2019




Photo Two

Photo Two Caption BACK OF BUILDING 01-14-2019

BUILDING PHOTOGRAPHS

ELEVATION CERTIFICATE

Continuation Page

OMB No. 1660-0008 Expiration Date: November 30, 2018

IMPORTANT: In these spaces,	FOR INSURANCE COMPANY USE Policy Number:		
Building Street Address (includir 11350 Stella Road			
City Norman	State Oklahoma	ZIP Code 73026	Company NAIC Number

If submitting more photographs than will fit on the preceding page, affix the additional photographs below. Identify all photographs with: date taken; "Front View" and "Rear View"; and, if required, "Right Side View" and "Left Side View." When applicable, photographs must show the foundation with representative examples of the flood openings or vents, as indicated in Section A8.




Photo One Caption SIDE OF BUILDING 01-14-2019

Photo Two